Lyndale Drive Retaining Wall Study

Public Meeting Registration: 6:00 - 6:30 Presentation and Discussion: 6:30 - 8:30 pm Tuesday, February 2nd, 2016







City of Winnipeg Preliminary Engineering Study for Lyndale Drive Retaining Wall February 2, 2016



Welcome

Thank you for attending tonight's public meeting for the Lyndale Drive Retaining Wall Study. This meeting is intended to provide you with a greater understanding of the project, to facilitate group discussions, and to hear back from the community on possible study outcomes.







City of Winnipeg Preliminary Engineering Study for Lyndale Drive Retaining Wall February 2, 2016

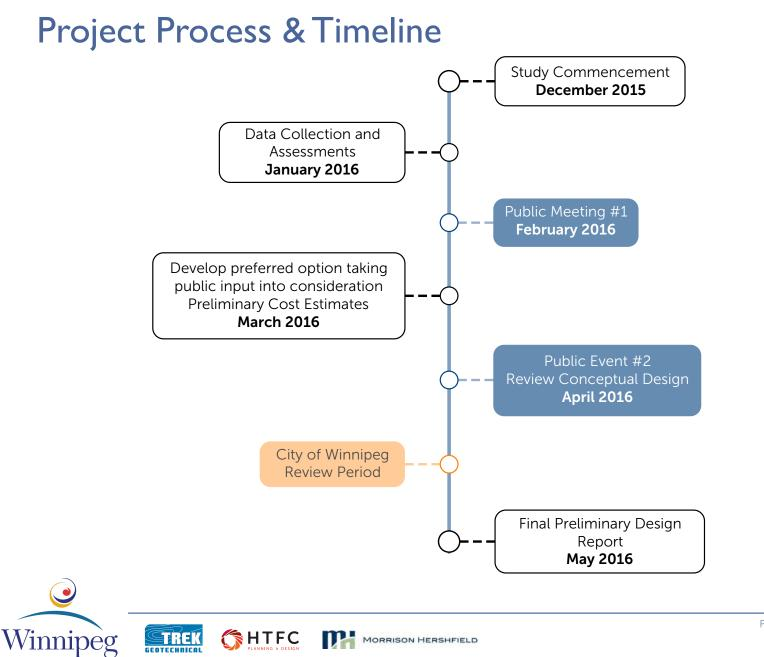
Introductions

Project Manager: Cam Ward, City of Winnipeg

Consultant Team:

James Blatz, TREK Geotechnical Michael Van Helden, TREK Geotechnical Bill Ebenspanger, Morrison Hershfield Glen Manning, HTFC Planning & Design Maureen Krauss, HTFC Planning & Design Rachelle Kirouac, HTFC Planning & Design





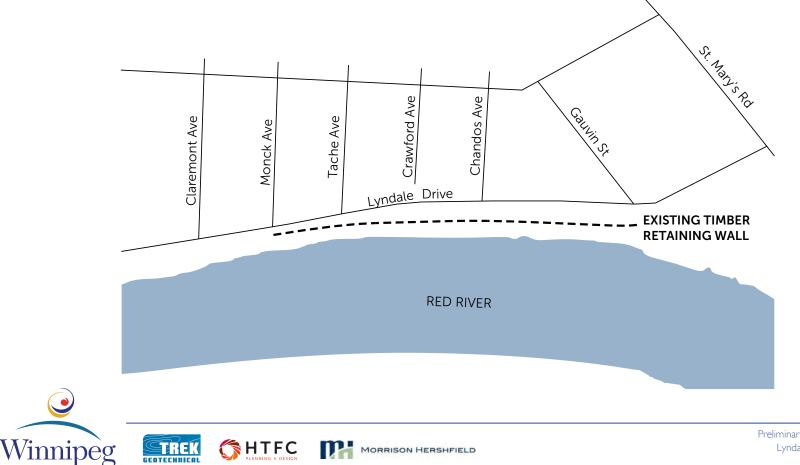
Tonight's Agenda

- I. Study Background
- 2. Primary Study Considerations
 - Guiding factors in determining study outcomes
- 3. Riverbank Stability Explained
 - Geotech 101
- 4. Possible Outcomes
 - What can be done?
- 5. REFRESHMENT BREAK
- 6. Facilitated Discussion Tables
 - Conversation tables to discuss possible outcomes and receive input
- 6. Summary of Presentation and Discussion Table Input



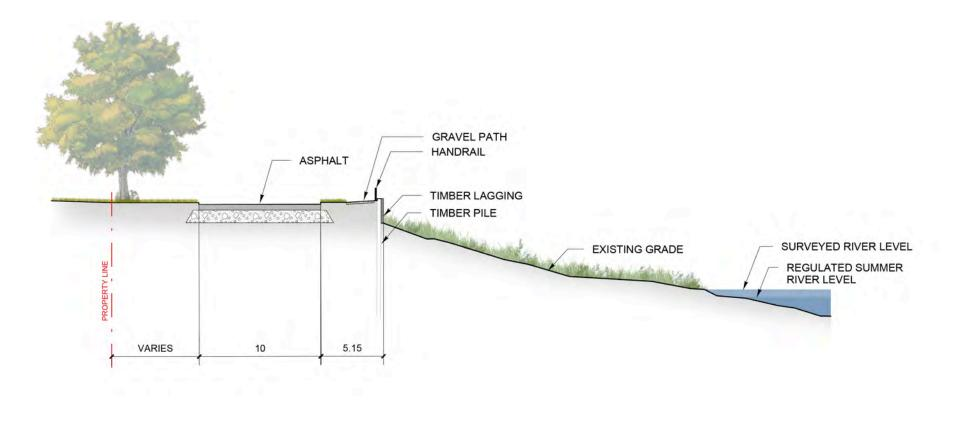
Study Background

The section of Lyndale Drive between Claremont Avenue and Gauvin Street has had a history of riverbank instabilities. Ongoing riverbank movements and deterioration of the retaining wall pose a risk to the road, dike, sewers, and other infrastructure at the top of the riverbank.



Study Background

Existing Conditions:





City of Winnipeg Preliminary Engineering Study for Lyndale Drive Retaining Wall February 2, 2016



Lyndale Drive – Road failures

Existing Timber Retaining Wall



City of Winnipeg Preliminary Engineering Study for Lyndale Drive Retaining Wall February 2, 2016

Primary Study Considerations

- Riverbank Stabilization
- Safety and Accessibility
- Bikes and Pedestrians
- Local Traffic and Parking Impacts
- Cost
- Construction Process (road blockages, traffic etc)
- Maintenance (snow clearing, mowing, trash pick-up)
- Appearance (Plantings, Materials, Views)
- Environmental Impacts



Riverbank Stability Explained – Geotech 101



Bottom of Slope at Red River



Lyndale Drive Riverbank







2013 Riverbank Instability – Monck to Tache









2013 Riverbank Instability – Monck to Tache

Man


"Head Scarp" for riverbank instability that initiated the movement







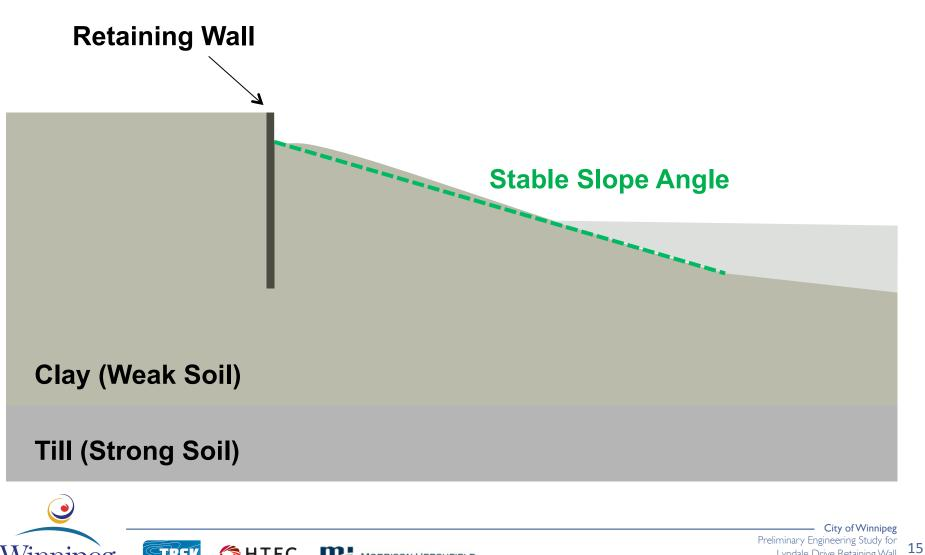
2013 Riverbank Instability – Monck to Tache











Winnipeg

STREK GEOTECHNICAL

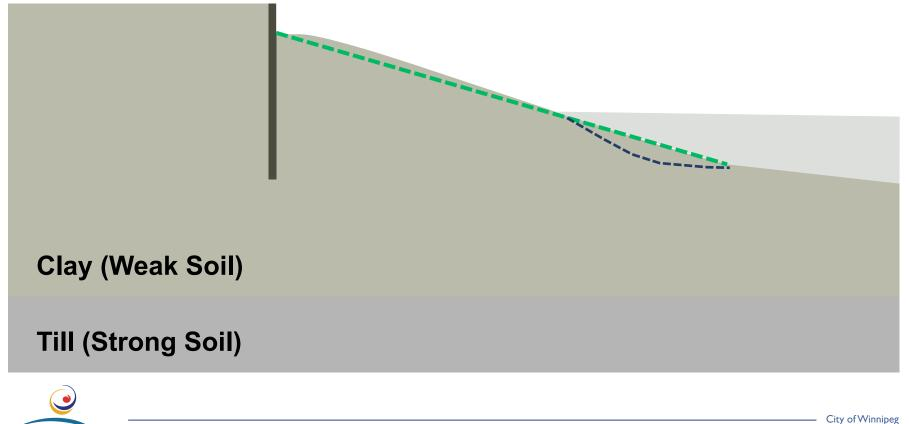
THTFC (

m-

MORRISON HERSHFIELD

Lyndale Drive Retaining Wall February 2, 2016

Erosion eats away soil near shoreline



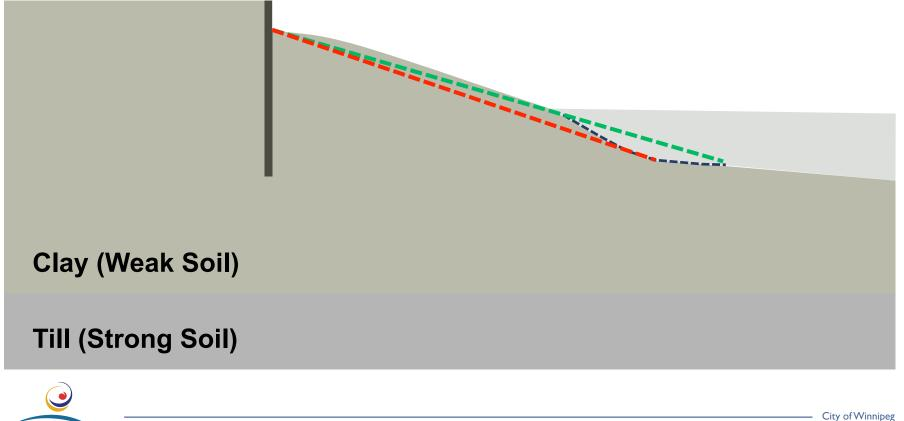
MORRISON HERSHFIELD

Winnipeg

STREK GEOTECHNICAL THTFC

Preliminary Engineering Study for Lyndale Drive Retaining Wall February 2, 2016

Unstable: Slope angle becomes steeper than the stable slope angle



Winnipeg

STREK GEOTECHNICAL **HTFC**

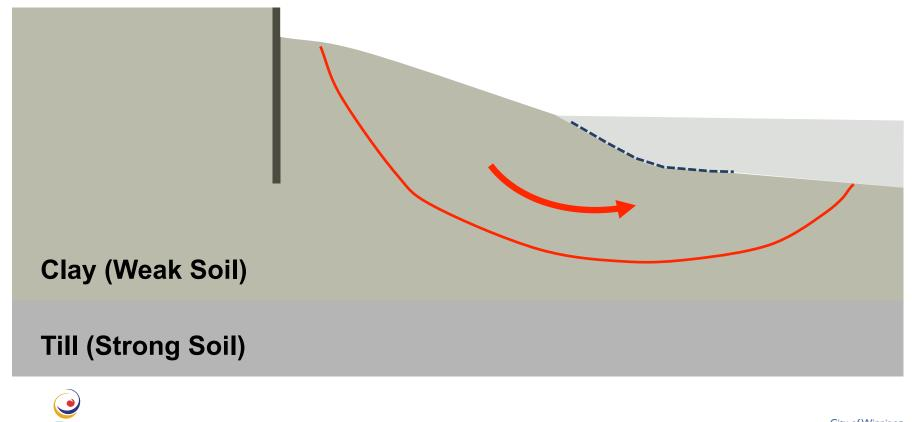
m-

MORRISON HERSHFIELD

Preliminary Engineering Study for Lyndale Drive Retaining Wall February 2, 2016

Riverbank Instability:

Imbalance in forces causes the riverbank to move



Winnipeg

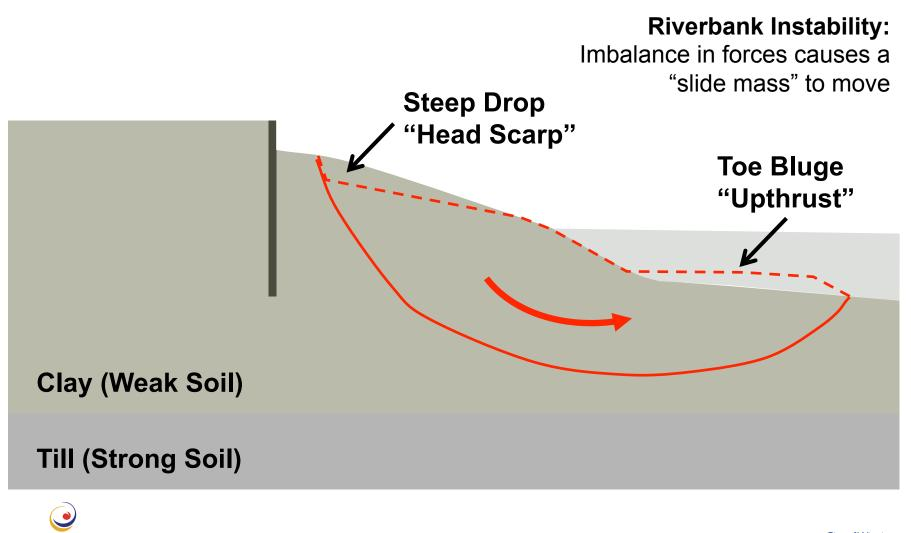
GEOTECHNICAL

HTFC

p-

MORRISON HERSHFIELD

"Physics" of Riverbank Stability



MORRISON HERSHFIELD

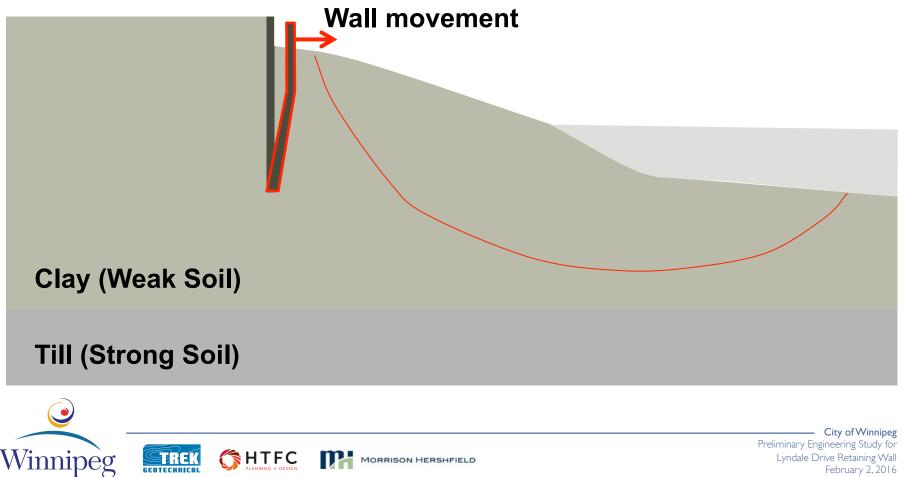
Winnipeg

HTFC

TREK

GEOTECHNICA

Riverbank movement can cause wall movement if not addressed



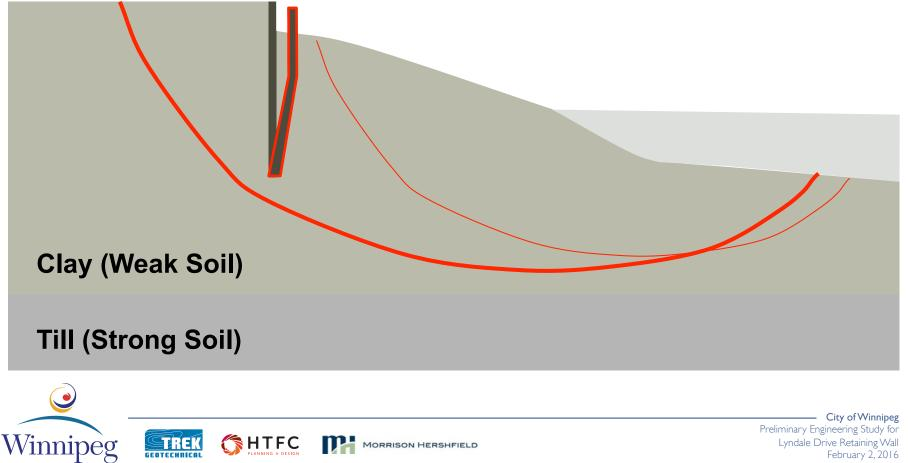
MORRISON HERSHFIELD

GEOTECHNICAL

20

February 2, 2016

"Retrogression" is when the head scarp moves farther from river



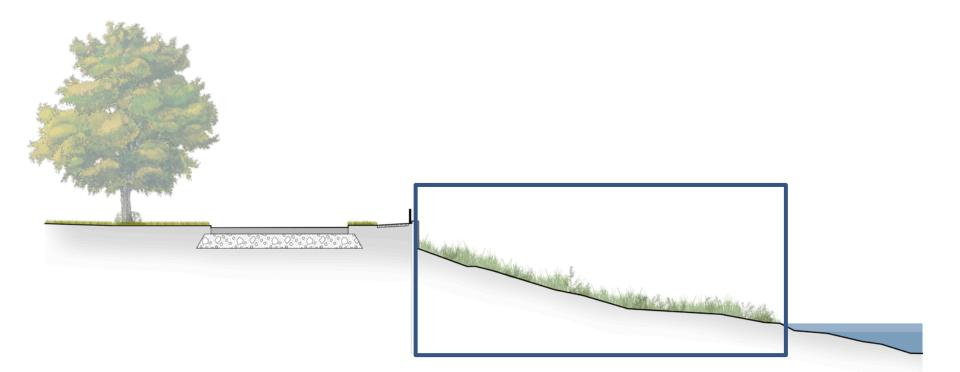
MORRISON HERSHFIELD

p-

21 Lyndale Drive Retaining Wall February 2, 2016

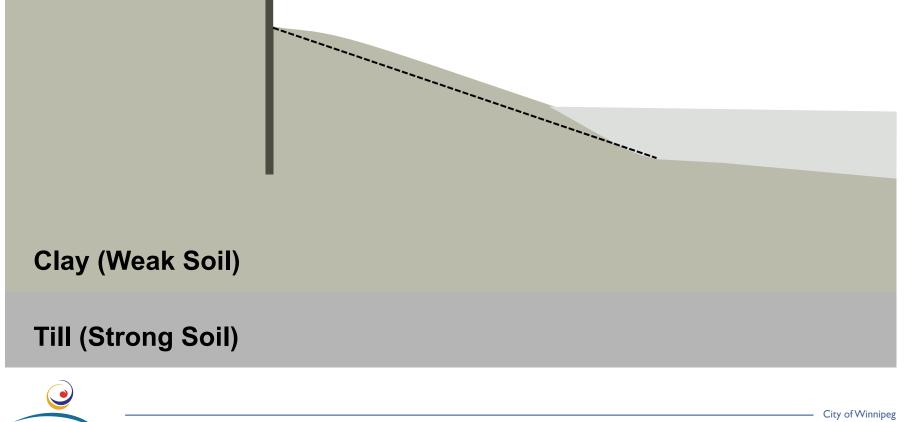
Possible Outcomes

Topic I: Riverbank Stabilization





Fill Placement Steepens Slope Angle Reduces Stability



Winnipeg

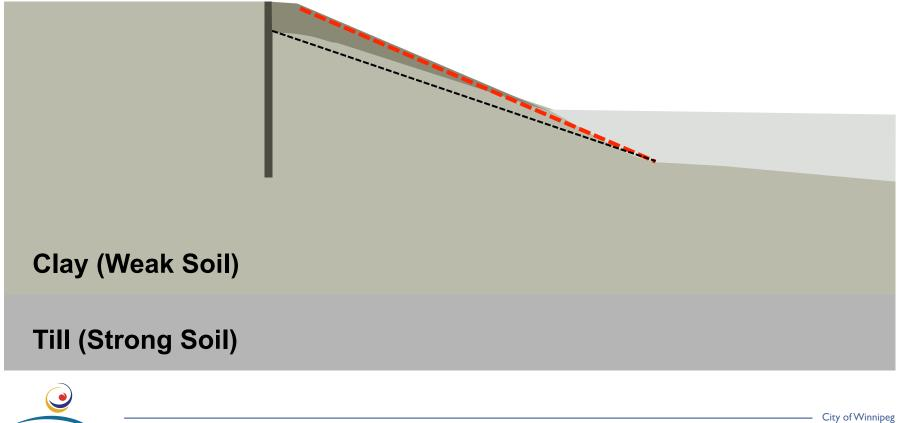
STREK GEOTECHNICAL **HTFC**

m-

MORRISON HERSHFIELD

Preliminary Engineering Study for Lyndale Drive Retaining Wall February 2, 2016

Fill Placement Steepens Slope Angle Reduces Stability



Winnipeg

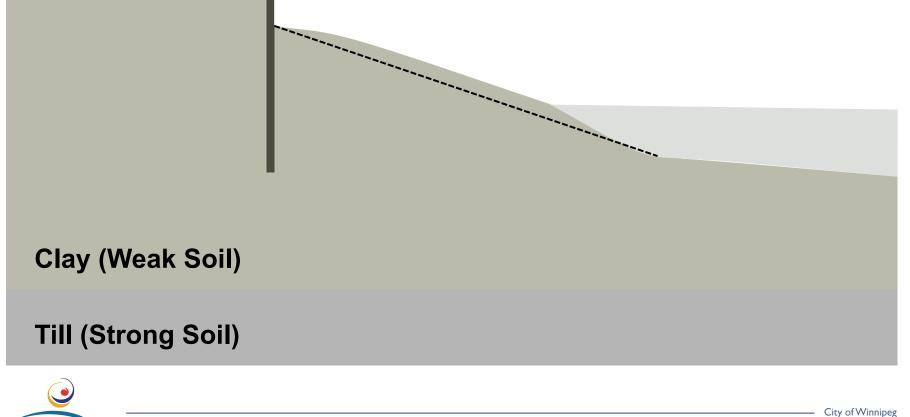
STREK GEOTECHNICAL **HTFC**

m-

MORRISON HERSHFIELD

Preliminary Engineering Study for Lyndale Drive Retaining Wall February 2, 2016

Soil Removal (from top of bank) "Offloads" the riverbank, flattens the slope angle Improves Stability



Winnipeg

HTFC

m-

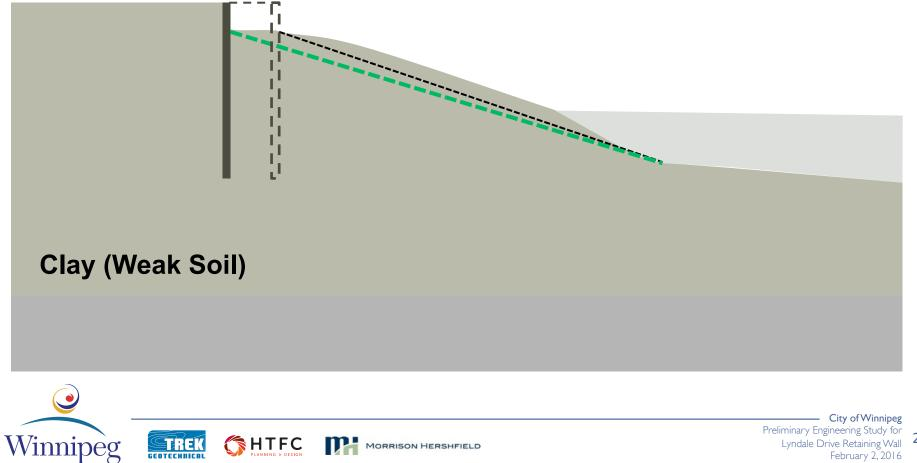
MORRISON HERSHFIELD

TREK

GEOTECHNICA

Preliminary Engineering Study for Lyndale Drive Retaining Wall February 2, 2016

Soil Removal (from top of bank) "Offloads" the riverbank, flattens the slope angle **Improves Stability**



TREK

GEOTECHNICAL

m-

MORRISON HERSHFIELD

26 Lyndale Drive Retaining Wall February 2, 2016

Rockfill Columns or Shear Keys strengthen the soils Steepens the "stable" slope angle **Improves stability** Clay (Weak Soil) Till (Strong Soil)

Winnipeg

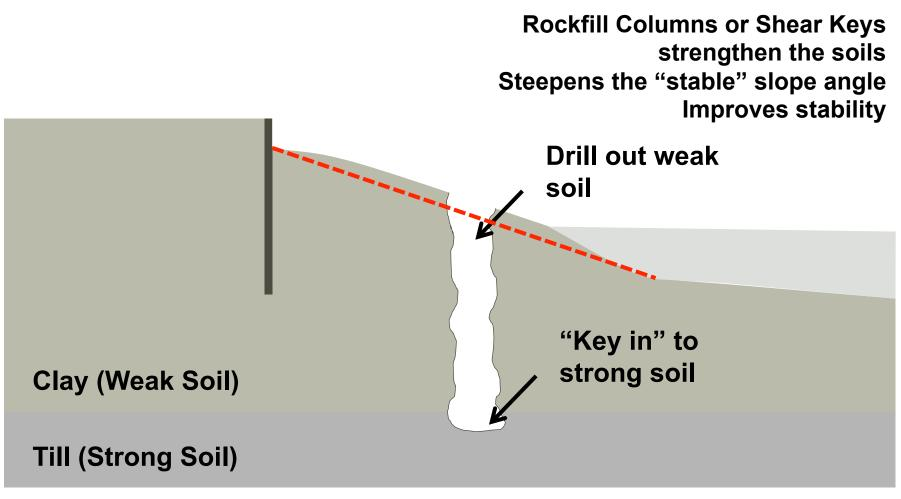
TREK

GEOTECHNICAL

HTFC

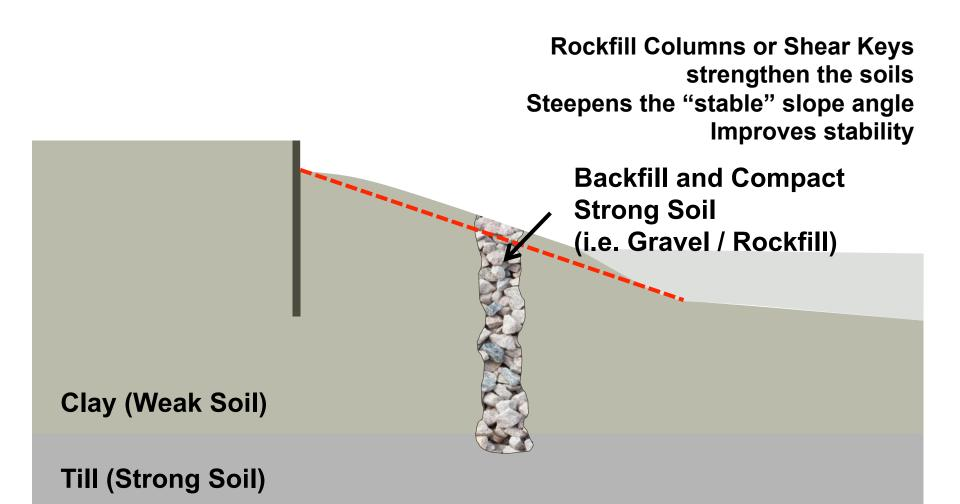
m

MORRISON HERSHFIELD

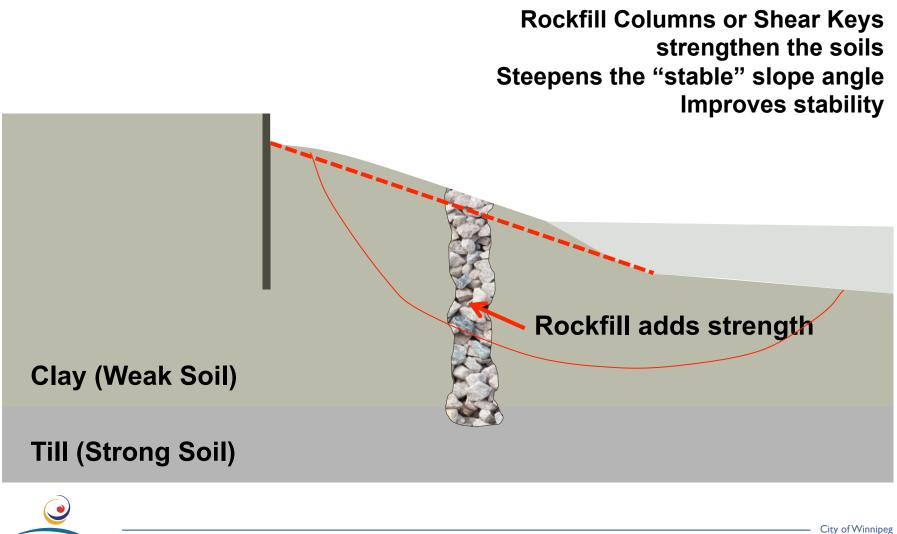


Winnipeg

MORRISON HERSHFIELD







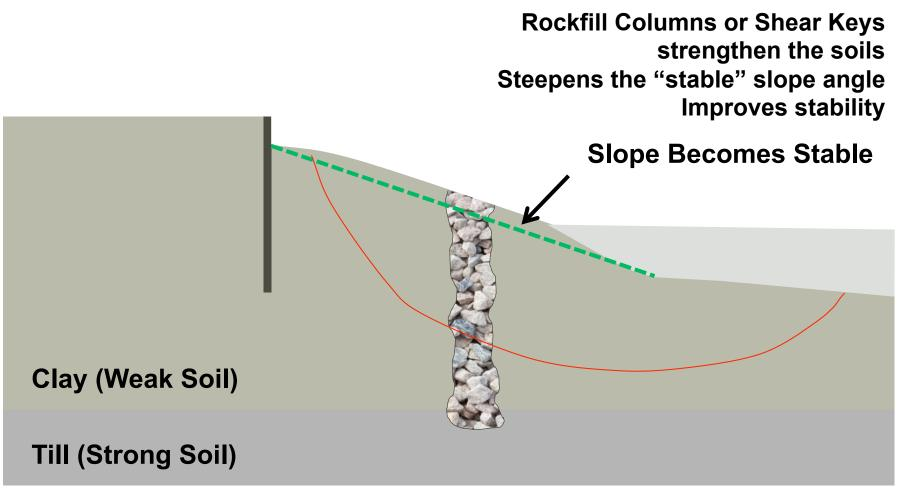
MORRISON HERSHFIELD

Winnipeg

TREK

GEOTECHNICAI

HTFC













City of Winnipeg Preliminary Engineering Study for Lyndale Drive Retaining Wall February 2, 2016

























Potential Solutions


- Offload or flatten slope
 - Move wall towards the road
 - Replace soil with lightweight materials
- Strengthen the slope
 - Rockfill columns
 - Eliminate Retaining Wall
- New stronger wall





Possible Outcomes

Topic 2: Transition Concepts

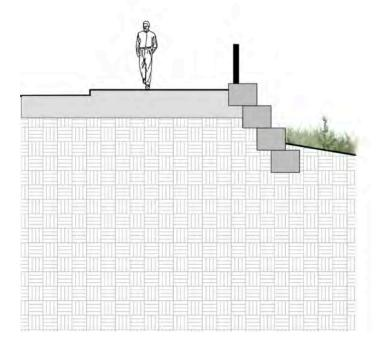


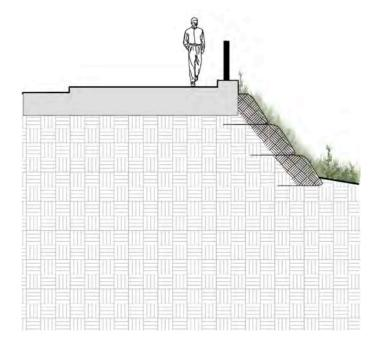


45° Green Wall

Concept I: Landscape Wall

Segmental Block Retaining Wall











Concept I: Landscape Wall

Segmental Block Retaining Wall



http://www.pondnpatio.com/hardscaping.htm

45° Green Wall

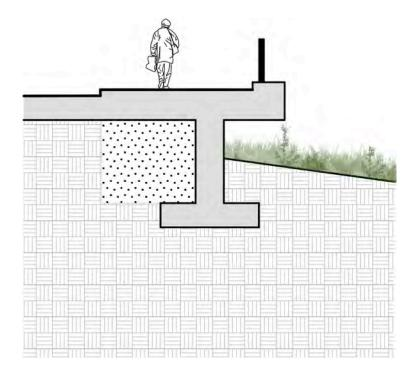


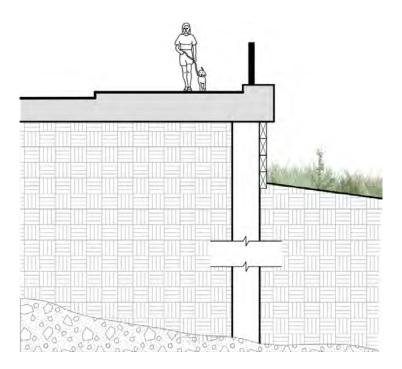
http://nilex.com/sites/default/files/Nilex-Presentation-TAC-2014-Supporting-Highway-Infrastructure-on-the-Canadian-Landscape.pdf





Concept 2: Structural Retaining Wall







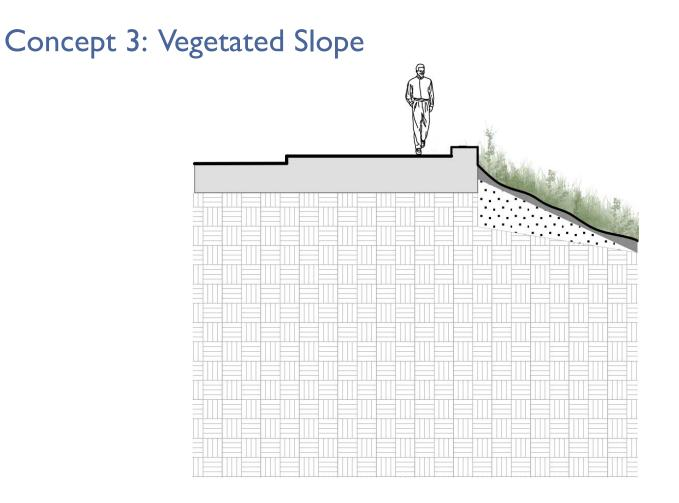
City of Winnipeg Preliminary Engineering Study for Lyndale Drive Retaining Wall February 2, 2016







MORRISON HERSHFIELD



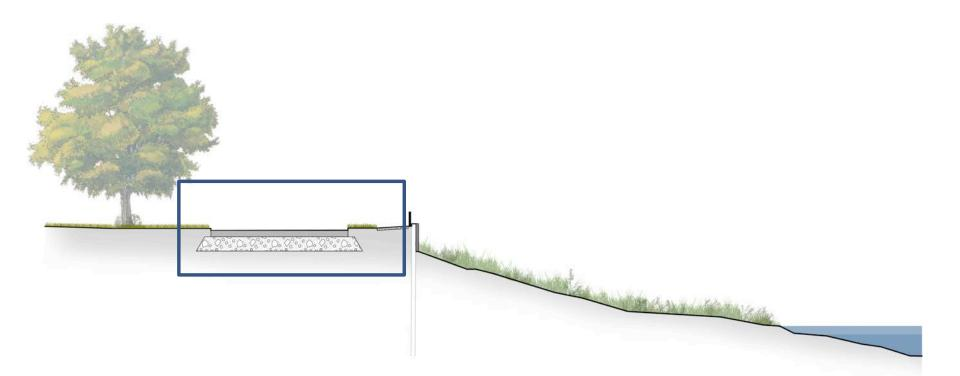






Possible Outcomes

Topic 3: Pedestrians and Cyclists





City of Winnipeg Preliminary Engineering Study for Lyndale Drive Retaining Wall February 2, 2016

Pedestrians and Cyclists









City of Winnipeg Preliminary Engineering Study for Lyndale Drive Retaining Wall February 2, 2016

Pedestrians and Cyclists









City of Winnipeg Preliminary Engineering Study for Lyndale Drive Retaining Wall February 2, 2016

****REFRESHMENT BREAK****



City of Winnipeg Preliminary Engineering Study for Lyndale Drive Retaining Wall February 2, 2016

Things to think about:

- Pedestrian Safety / Handrails
- Lower Bank Trail access to and use of the lower bank
- Crime prevention through Environmental Design
- Location and type of pedestrian and cycling pathways
- Landscaping
- Impacts on Lyndale Drive width and parking considerations
- Sunday closures, Manitoba Marathon





DISCUSSION TABLES











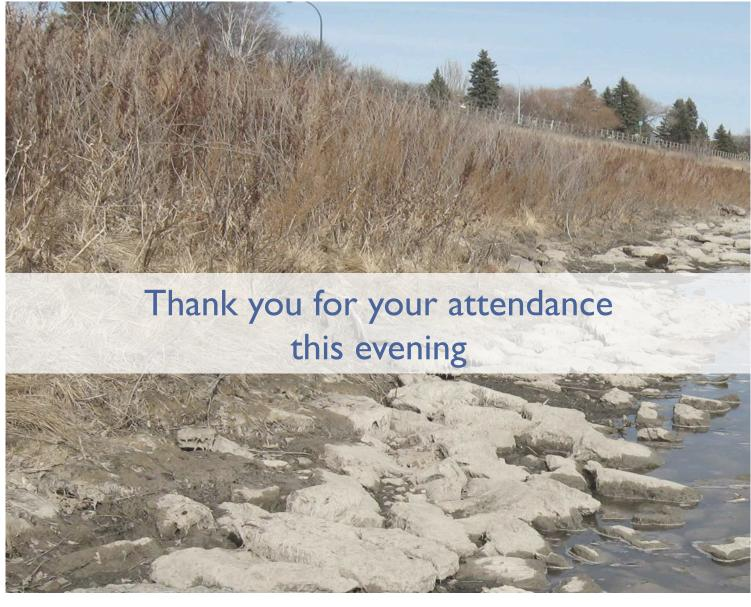
PRESENTATION SUMMARY AND REVIEW OF GROUP DISCUSSIONS

















City of Winnipeg Preliminary Engineering Study for Lyndale Drive Retaining Wall February 2, 2016